MARBL-DART: An Ensemble System for Biogeochemical Data Assimilation

Project 8, SIParCS 2023

Robin Armstrong (Cornell University, Center for Applied Mathematics) <u>Mentors</u>: Moha Gharamti, Dan Amrhein, Kristen Krumhardt, Mike Levy, Helen Kershaw

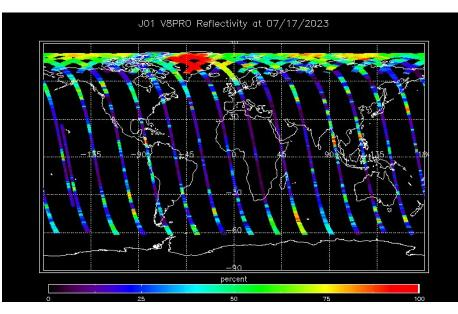


August 1st, 2023

Part 1: Introduction



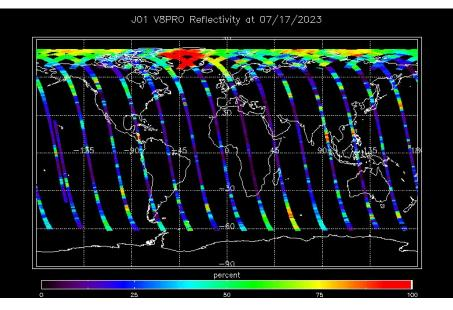
 Data assimilation is about combining computer models with empirical data.



Ozone data from the NOAA-20 satellite, taken on July 17th, 2023. Source: https://www.ospo.noaa.gov/data/atmosphere/ozone/ Products_atmosphere_OMPS.html.



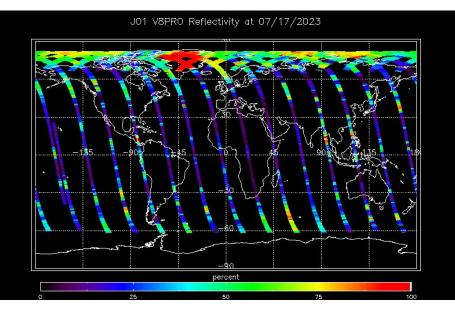
- Data assimilation is about combining computer models with empirical data.
- Computer models will usually be **biased**; they can't capture the full complexity of the Earth system!



Ozone data from the NOAA-20 satellite, taken on July 17th, 2023. Source: https://www.ospo.noaa.gov/data/atmosphere/ozone/ Products_atmosphere_OMPS.html.

NCAR | Part 1: Introduction

- Data assimilation is about combining computer models with empirical data.
- Computer models will usually be **biased**; they can't capture the full complexity of the Earth system!
- Data, on the other hand, comes with measurement errors and may be sparse.

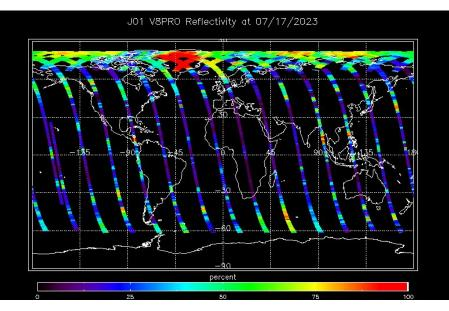


Ozone data from the NOAA-20 satellite, taken on July 17th, 2023. Source: https://www.ospo.noaa.gov/data/atmosphere/ozon

https://www.ospo.noaa.gov/data/atmosphere/ozone/ Products_atmosphere_OMPS.html.



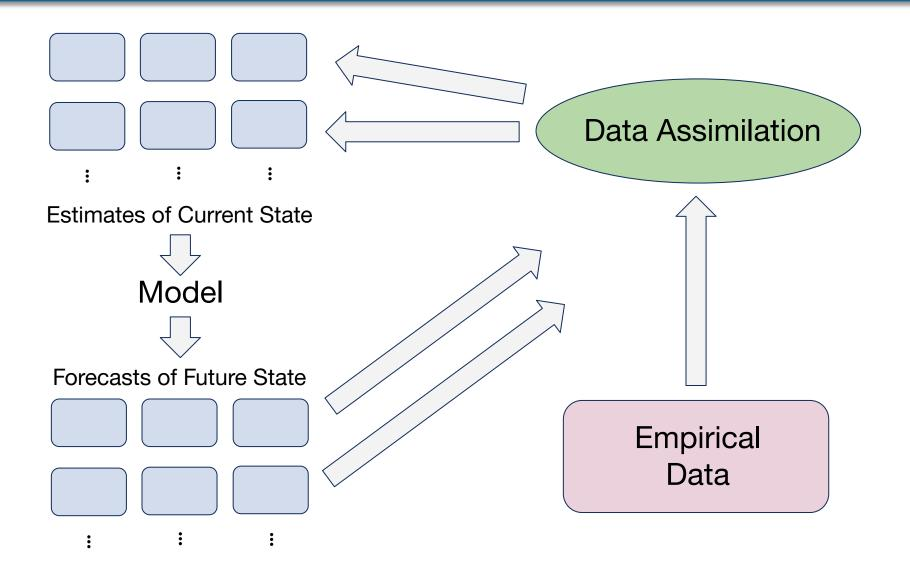
- Data assimilation is about combining computer models with empirical data.
- Computer models will usually be **biased**; they can't capture the full complexity of the Earth system!
- Data, on the other hand, comes with measurement errors and may be sparse.
- Data assimilation balances the uncertainty in the data against the uncertainty in the model, finding a middle ground which is closer to the truth.

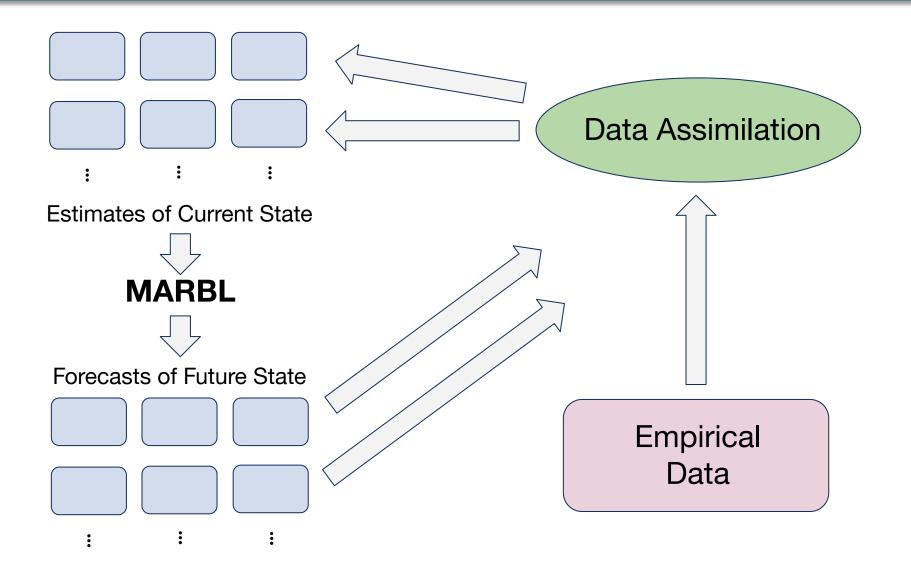


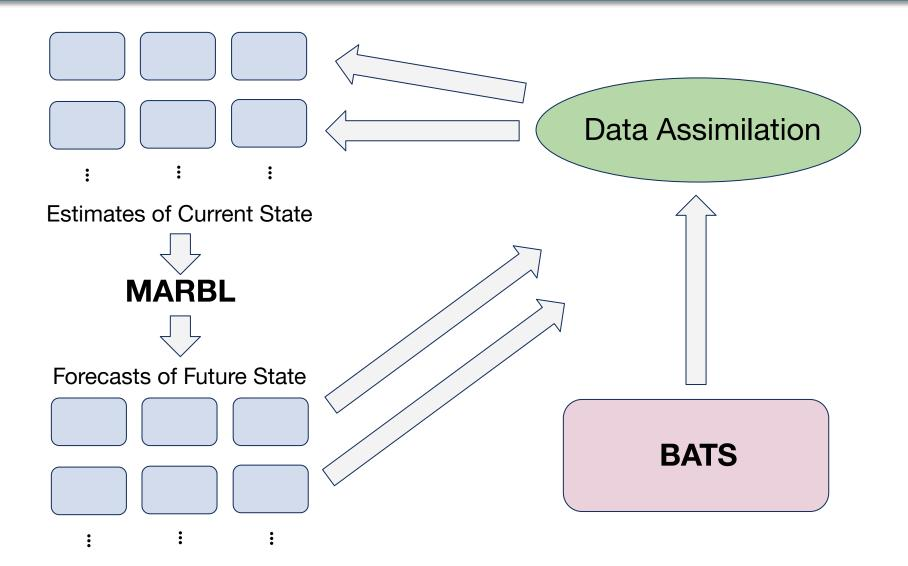
Ozone data from the NOAA-20 satellite, taken on July 17th, 2023. Source:

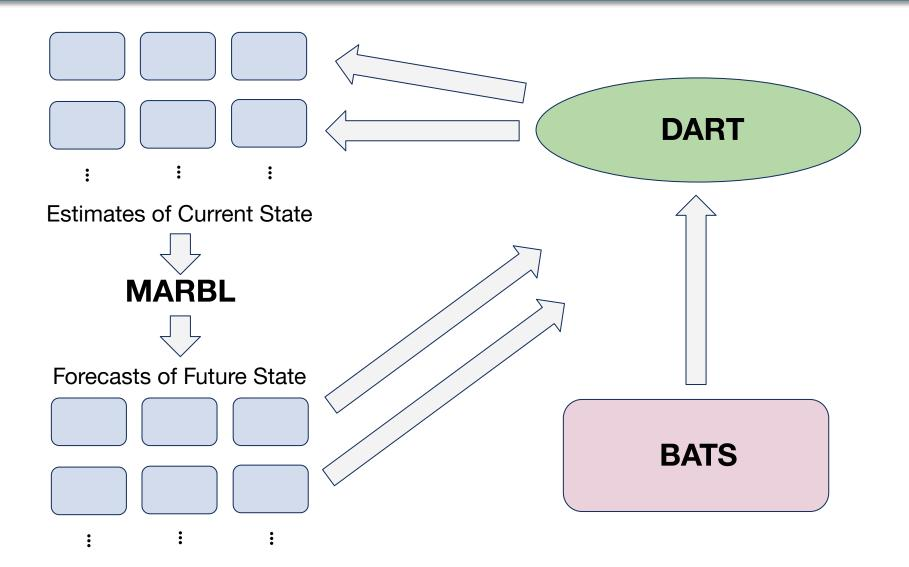
https://www.ospo.noaa.gov/data/atmosphere/ozone/ Products_atmosphere_OMPS.html.

Part 1: Introduction











PROJECT OBJECTIVE

Project Objective: we build an **ensemble data assimilation system** for forecasting **ocean biogeochemistry** in a single-column ocean model. Our system allows forecasts of the Marine Biogeochemistry Library (**MARBL**) to be combined with real world measurements using the Data Assimilation Research Testbed (**DART**).

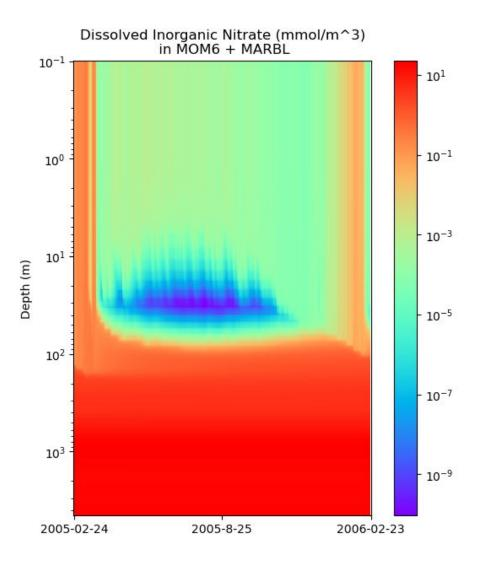


Part 2: Project Components



<u>MOM6</u>

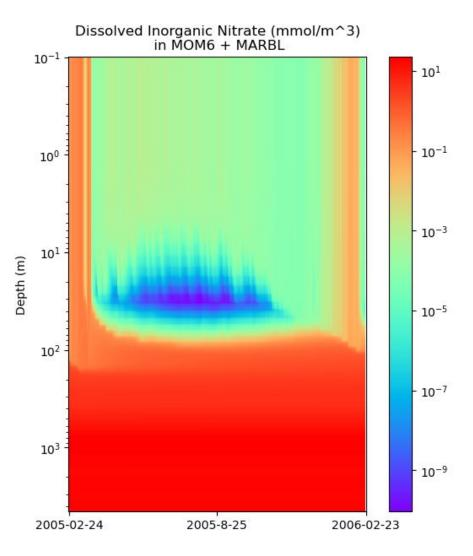
• MOM6 is the Modular Ocean Model.



NCAR | Part 2: Project Components

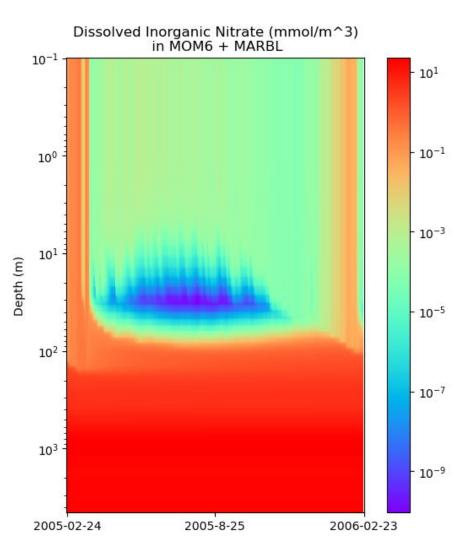
<u>MOM6</u>

- MOM6 is the **Modular Ocean Model**.
- Able to run with CESM, but we're running it **standalone**.



<u>MOM6</u>

- MOM6 is the Modular Ocean Model.
- Able to run with CESM, but we're running it **standalone**.
- Simulating only a **single ocean column** (BATS station).

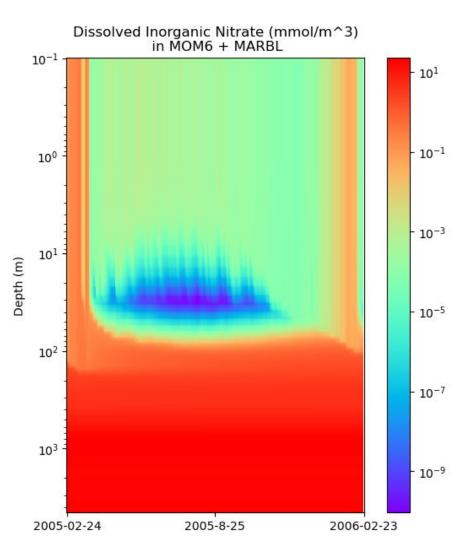


<u>MOM6</u>

- MOM6 is the **Modular Ocean Model**.
- Able to run with CESM, but we're running it **standalone**.
- Simulating only a **single ocean column** (BATS station).

MARBL

 MARBL is the Marine Biogeochemistry Library [3].

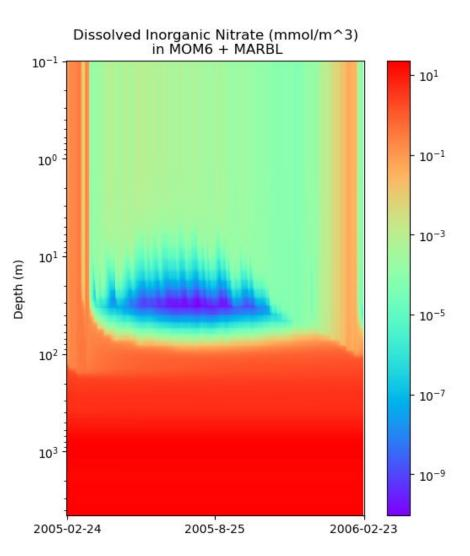


<u>MOM6</u>

- MOM6 is the **Modular Ocean Model**.
- Able to run with CESM, but we're running it **standalone**.
- Simulating only a **single ocean column** (BATS station).

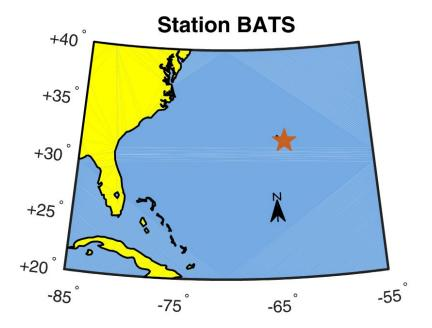
MARBL

- MARBL is the Marine Biogeochemistry Library [3].
- Simulates many BGC tracers, for example:
 - Nutrient concentrations (phosphate, nitrate, etc).
 - Concentrations of dissolved gasses (O2 and CO2).
 - Plankton concentrations.





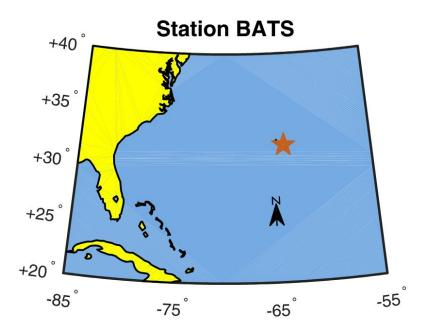
• BATS is the **Bermuda Atlantic Time-Series Study**.







- BATS is the **Bermuda Atlantic Time-Series Study**.
- Measurements of physical and biogeochemical variables at various depths, taken from a water column in Bermuda.



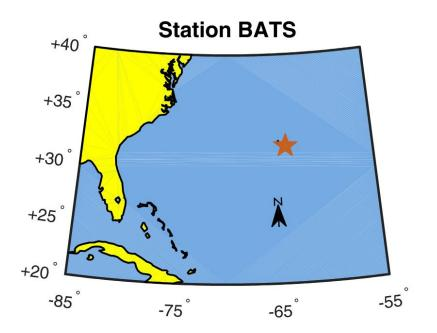




- BATS is the **Bermuda Atlantic Time-Series Study**.
- Measurements of physical and biogeochemical variables at various depths, taken from a water column in Bermuda.
- Examples:

NCAR

- Temperature
- Salinity
- Concentrations of O2, CO2
- Nutrient concentrations (nitrate, phosphate, etc)

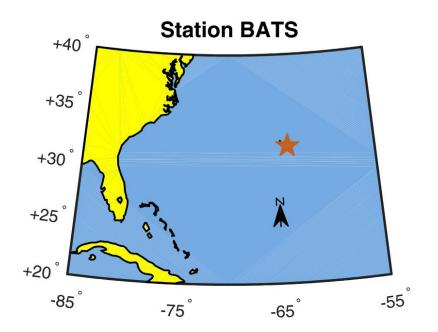




- BATS is the Bermuda Atlantic Time-Series Study.
- Measurements of physical and biogeochemical variables at various depths, taken from a water column in Bermuda.
- Examples:

NCAR


- Temperature
- Salinity
- Concentrations of O2, CO2
- Nutrient concentrations (nitrate, phosphate, etc)
- 35 years of data, spanning from 1988 to present.





 DART is the Data Assimilation Research Testbed [1].










- DART is the Data Assimilation Research Testbed [1].
- Fortran software developed by NCAR in the Data Assimilation Research Section (DAReS).










- DART is the Data Assimilation Research Testbed [1].
- Fortran software developed by NCAR in the Data Assimilation Research Section (DAReS).
- Capable of running many different algorithms for ensemble data assimilation.










- DART is the Data Assimilation Research Testbed [1].
- Fortran software developed by NCAR in the Data Assimilation Research Section (DAReS).
- Capable of running many different algorithms for ensemble data assimilation.
- Built for **portability**; can be interfaced to any model by implementing a few functions.








- DART is the Data Assimilation Research Testbed [1].
- Fortran software developed by NCAR in the Data Assimilation Research Section (DAReS).
- Capable of running many different algorithms for ensemble data assimilation.
- Built for portability; can be interfaced to any model by implementing a few functions.
- Includes small, self-contained models which serve as data assimilation tutorials.

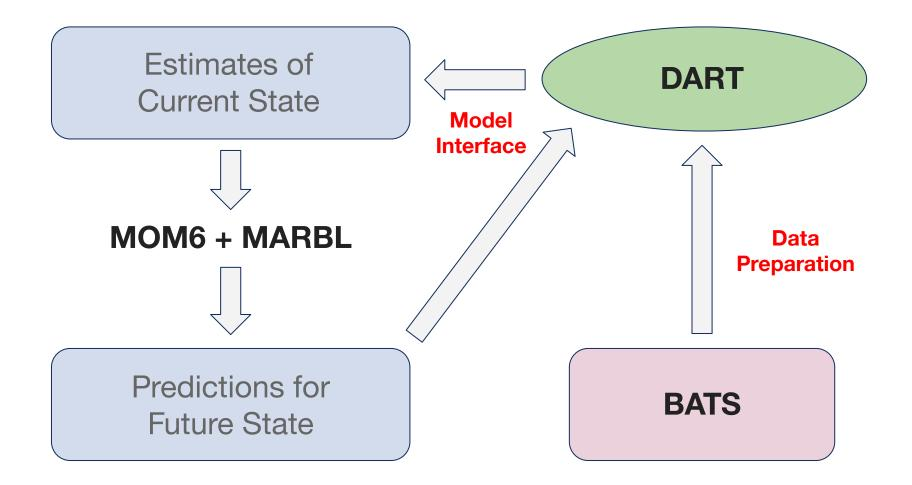




Part 3: Building a Data Assimilation System

NCAR Part 3: Building a Data Assimilation System

PUTTING THE PIECES TOGETHER



DATA PREPARATION

Converter

/Variables					
Id ,	yyyymmdd,	decy	,	time	, latN
1000100112	19881020	1988.80311		2230	31.783
1000100111	19881020	1988.80311		2230	31.783
1000100110	19881020	1988.80311		2230	31.783
1000100109	19881020	1988.80311		2230	31.783
1000100108	19881020	1988.80311		2230	31.783
1000100107	19881020	1988.80311		2230	31.783
1000100106	19881020	1988.80311		2230	31.783
1000100105	19881020	1988.80311		2230	31.783
1000100104	19881020	1988.80311		2230	31.783
1000100103	19881020	1988.80311		2230	31.783
1000100102	19881020	1988.80311		2230	31.783
1000100101	19881020	1988.80311		2230	31.783
1000108112	19881021	1988.80330		455	31.833
1000108111	19881021	1988.80330		455	31.833
1000108110	19881021	1988.80330		455	31.833
1000108109	19881021	1988.80330		455	31.833
1000108108	19881021	1988.80330		455	31.833
1000108107	19881021	1988.80330		455	31.833
1000108106	19881021	1988.80330		455	31.833
1000108105	19881021	1988.80330		455	31.833
1000108104	19881021	1988.80330		455	31.833
1000108103	19881021	1988.80330		455	31.833
1000108102	19881021	1988.80330		455	31.833
1000108101	19881021	1988.80330		455	31.833

BATS Data Format

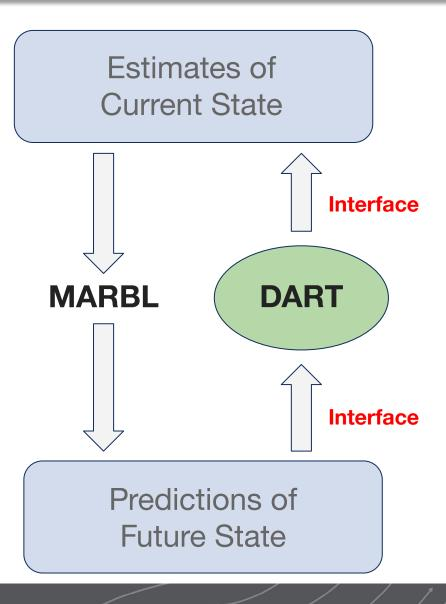
NCAR

UCAR

obs_sequence obs_type_definitions 7 67 POLY_ELECTRODE_OXYGEN 68 TITRATION_ALKALINITY 69 CATALYTIC_CARBON 70 UV_OXY_NITROGEN 71 CFA_NITRATE 72 CFA_SILICATE 73 CFA_PHOSPHATE num_copies: 1 num_qc: 1 num_obs: 113 max_num_obs: 113 observation Data QC first: 1 last: 113 OBS 1 201.60000000000 0.000000000000E+000 -1 2 -1 obdef loc3d 1.117010721276371 0.5410520681182421 kind 67 83100 147611 1625.70240000000 0.000000000000E+000 0.000000000000E+000 0.0000000000000E+000 0.00000000000000E+000 0.00000000000000000000000000000000					
7 67 POLY_ELECTRODE_OXYGEN 68 TITRATION_ALKALINITY 69 CATALYTIC_CARBON 70 UV_OXY_NITROGEN 71 CFA_NITRATE 72 CFA_SILICATE 73 CFA_PHOSPHATE num_copies: 1 num_qc: 1 num_obs: 113 max_num_obs: 113 observation Data QC first: 1 last: 113 OBS 1 201.60000000000000000 0.000000000000000000					
67 POLY_ELECTRODE_OXYGEN 68 TITRATION_ALKALINITY 69 CATALYTIC_CARBON 70 UV_OXY_NITROGEN 71 CFA_NITRATE 72 CFA_SILICATE 73 CFA_PHOSPHATE num_copies: 1 num_qc: 1 num_obs: 113 max_num_obs: 113 observation Data QC first: 1 last: 113 OBS 1 201.60000000000 0.00000000000000 0.00000000	obs_type		ns		
68 TITRATION_ALKALINITY 69 CATALYTIC_CARBON 70 UV_OXY_NITROGEN 71 CFA_NITRATE 72 CFA_SILICATE 73 CFA_PHOSPHATE num_copies: 1 num_qc: 1 num_obs: 113 max_num_obs: 113 observation Data QC first: 1 last: 113 OBS 1 201.60000000000 0.00000000000000 0.00000000					
69 CATALYTIC_CARBON 70 UV_OXY_NITROGEN 71 CFA_NITRATE 72 CFA_SILICATE 73 CFA_PHOSPHATE num_copies: 1 num_qc: 1 num_obs: 113 max_num_obs: 113 observation Data QC first: 1 last: 113 OBS 1 201.60000000000 0.000000000000000000000000				방법 승규가 많은 것 같아요. 이렇게 집에 있는 것 같아요. 이렇게 하는 것 같아요. 이렇게 하는 것이 없다. 이렇게 않는 것이 없다. 이렇게 하는 것이 없다. 이렇게 하는 것이 없다. 이렇게 않는 것이 없다. 이렇게 않는 것이 없다. 이렇게 있는 것이 없다. 이렇게 않는 것이 않는 것이 없다. 이렇게 않는 것이 없다. 이렇게 않는 것이 않는 것이 없다. 이렇게 않는 것이 않는 것이 없다. 이렇게 않는 것이 않는 것이 않는 것이 않는 것이 없다. 이렇게 않는 것이 않는 않 것이 않는 것이 않이 않 않는 것이 않이 않는 것이 않는 것이 않	
70 UV_OXY_NITROGEN 71 CFA_NITRATE 72 CFA_SILICATE 73 CFA_PHOSPHATE num_copies: 1 num_qc: 1 num_obs: 113 max_num_obs: 113 observation Data QC first: 1 last: 113 OBS 1 201.60000000000 0.000000000000000000000000					
71 CFA_NITRATE 72 CFA_SILICATE 73 CFA_PHOSPHATE num_copies: 1 num_qc: 1 num_obs: 113 max_num_obs: 113 observation Data QC first: 1 last: 113 OBS 1 201.600000000000 0.00000000000000000000000					
72 CFA_SILICATE 73 CFA_PHOSPHATE num_copies: 1 num_qc: 1 num_obs: 113 max_num_obs: 113 observation Data QC first: 1 last: 113 OBS 1 201.60000000000 0.000000000000E+000 -1 2 -1 obdef loc3d 1.117010721276371 0.5410520681182421 kind 67 83100 147611 1625.70240000000 OBS 2 2384.20000000000 0.000000000000E+000				N	
73 CFA_PHOSPHATE num_copies: 1 num_qc: 1 num_obs: 113 max_num_obs: 113 observation Data QC first: 1 last: 113 OBS 1 201.60000000000 0.00000000000E+000 -1 2 -1 obdef loc3d 1.117010721276371 0.5410520681182421 kind 67 83100 147611 1625.70240000000 OBS 2 2384.20000000000 0.000000000000E+000					
<pre>num_copies: 1 num_qc: 1 num_obs: 113 max_num_obs: 113 observation Data QC first: 1 last: 113 OBS 1 201.600000000000000000000000000000000000</pre>					
<pre>num_obs: 113 max_num_obs: 113 observation Data QC first: 1 last: 113 OBS 1 201.60000000000 0.0000000000E+000 -1 2 -1 obdef loc3d 1.117010721276371 0.5410520681182421 kind 67 83100 147611 1625.70240000000 OBS 2 2384.2000000000 0.000000000E+000</pre>			HOSPHATE		
observation Data QC first: 1 last: 113 OBS 1 201.60000000000 0.00000000000E+000 -1 2 -1 obdef loc3d 1.117010721276371 0.5410520681182421 kind 67 83100 147611 1625.70240000000 OBS 2 2384.20000000000 0.000000000000E+000				num_qc:	
Data QC first: 1 last: 113 OBS 1 201.60000000000 0.00000000000E+000 -1 2 -1 obdef loc3d 1.117010721276371 0.5410520681182421 kind 67 83100 147611 1625.70240000000 OBS 2 2384.20000000000 0.000000000000E+000			113 max	k_num_obs:	113
first: 1 last: 113 OBS 1 201.6000000000 0.00000000000E+000 -1 2 -1 obdef loc3d 1.117010721276371 0.5410520681182421 kind 67 83100 147611 1625.70240000000 OBS 2 2384.20000000000 0.000000000000E+000	observat	ion			
OBS 1 201.60000000000 0.00000000000E+000 -1 2 -1 obdef loc3d 1.117010721276371 0.5410520681182421 kind 67 83100 147611 1625.70240000000 OBS 2 2384.20000000000 0.00000000000E+000	Data QC				
201.6000000000 0.00000000000E+000 -1 2 -1 obdef loc3d 1.117010721276371 0.5410520681182421 kind 67 83100 147611 1625.70240000000 OBS 2 2384.20000000000 0.000000000000E+000	first:		1 last	: 113	
0.00000000000E+000 -1 2 -1 obdef loc3d 1.117010721276371 0.5410520681182421 kind 67 83100 147611 1625.70240000000 OBS 2 2384.20000000000 0.00000000000E+000					
-1 2 -1 obdef loc3d 1.117010721276371 0.5410520681182421 kind 67 83100 147611 1625.70240000000 OBS 2 2384.20000000000 0.000000000000E+000	201.6	0000000000	0		
obdef loc3d 1.117010721276371 0.5410520681182421 kind 67 83100 147611 1625.70240000000 OBS 2 2384.200000000000 0.0000000000000E+000	0.0000	0000000000	0E+000		
loc3d 1.117010721276371 0.5410520681182421 kind 67 83100 147611 1625.70240000000 OBS 2 2384.20000000000 0.000000000000E+000		-1	2	-1	
1.117010721276371 0.5410520681182421 kind 67 83100 147611 1625.70240000000 OBS 2 2384.20000000000 0.000000000000E+000	obdef				
kind 67 83100 147611 1625.70240000000 OBS 2 2384.20000000000 0.000000000000E+000	loc3d				
67 83100 147611 1625.70240000000 OBS 2 2384.20000000000 0.000000000000E+000	1.1	1701072127	6371	0.5410520681	182421
83100 147611 1625.70240000000 OBS 2 2384.2000000000 0.000000000000E+000	kind				
1625.7024000000 OBS 2 2384.2000000000 0.000000000000E+000		67			
OBS 2 2384.2000000000 0.0000000000000E+000	83100	147611			
2384.2000000000 0.000000000000000E+000	1625.	7024000000	0		
0.00000000000000E+000	OBS	2			
	2384.	2000000000	0		
1 3 -1	0.0000	0000000000	0E+000		
		1	3	-1	

DART Data Format

 DART and MOM6 + MARBL are completely different softwares.
 They need to talk to each other.



Part 3: Building a Data Assimilation System

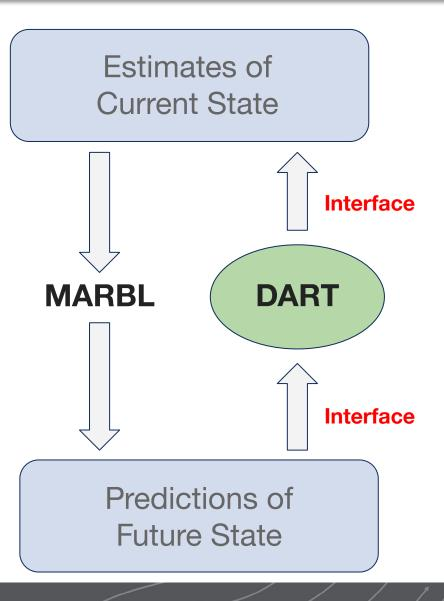
NCAR

UCAR

- DART and MOM6 + MARBL are completely different softwares.
 They need to talk to each other.
- This requires a set of interface functions which tell DART how to:

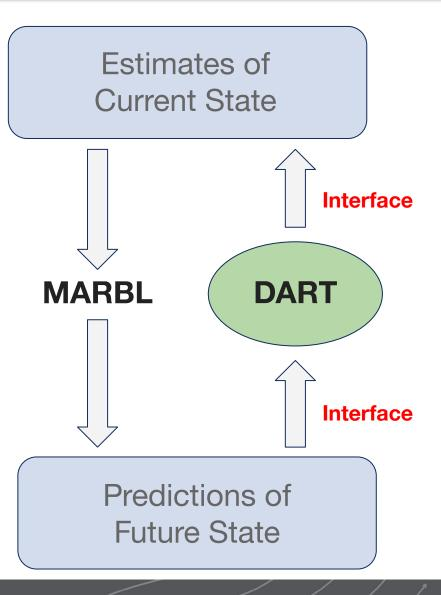
NCAR

Read outputs produced by the model.



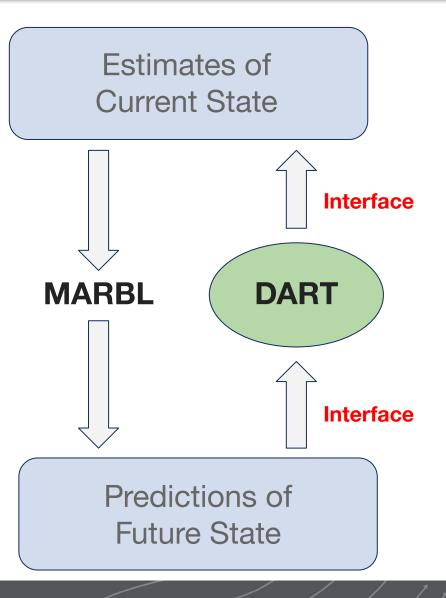
- DART and MOM6 + MARBL are completely different softwares.
 They need to talk to each other.
- This requires a set of interface functions which tell DART how to:

- Read outputs produced by the model.
- Write inputs for the model to use.

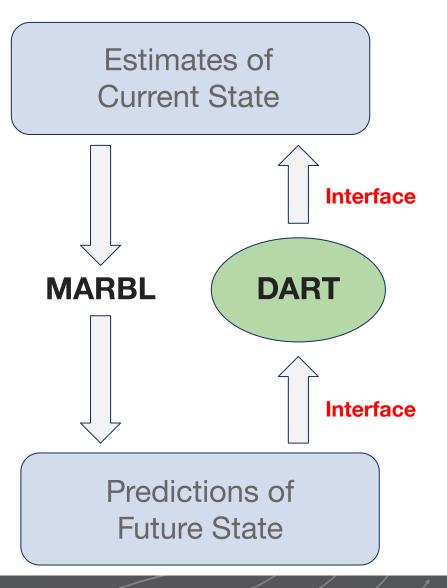


- DART and MOM6 + MARBL are completely different softwares.
 They need to talk to each other.
- This requires a set of interface functions which tell DART how to:

- Read outputs produced by the model.
- Write inputs for the model to use.
- Interpolate from the model grid onto the measurement location.



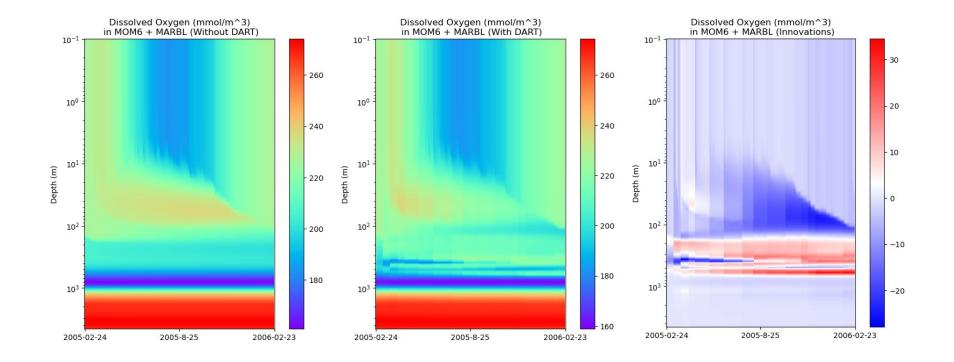
- DART and MOM6 + MARBL are completely different softwares.
 They need to talk to each other.
- This requires a set of interface functions which tell DART how to:
 - Read outputs produced by the model.
 - Write inputs for the model to use.
 - Interpolate from the model grid onto the measurement location.
- Writing this interface was the most complicated part of the implementation.



Part 4: Results



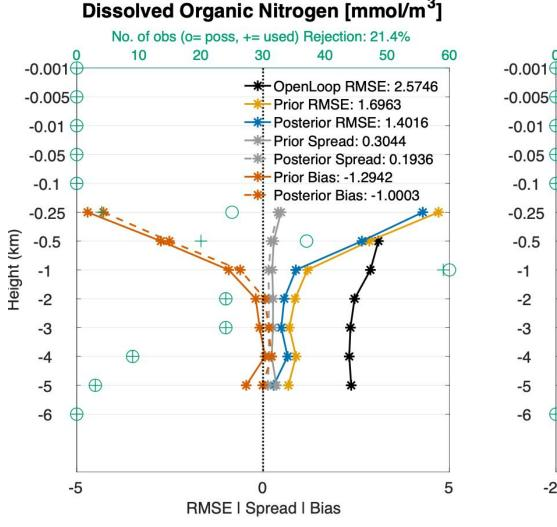
HOVMÖLLER DIAGRAMS



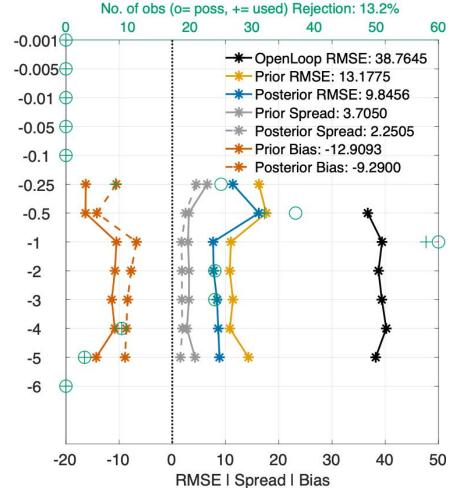


DART DIAGNOSTICS

Assimilation Period: 24-Feb-2005 : 22-Feb-2006



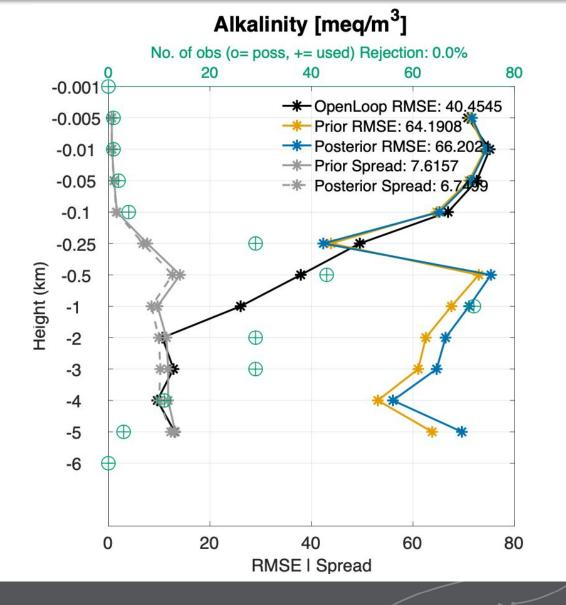
Dissolved Organic Carbon [mmol/m³]



Part 4: Results

NCAR

WHAT'S GOING ON WITH ALKALINITY?



Part 4: Results

NCAR

UCAR

Part 5: Conclusions



• MARBL-DART provides the **novel capability** to **assimilate data into the MARBL biogeochemistry model**.



- MARBL-DART provides the **novel capability** to **assimilate data into the MARBL biogeochemistry model**.
- Broadly, MARBL-DART produces forecasts that are more accurate than those produced by MARBL alone.



- MARBL-DART provides the **novel capability** to **assimilate data into the MARBL biogeochemistry model**.
- Broadly, MARBL-DART produces forecasts that are more accurate than those produced by MARBL alone.
- More work is needed to explain MARBL-DART's anomalous alkalinity forecasts.



- MARBL-DART provides the **novel capability** to **assimilate data into the MARBL biogeochemistry model**.
- Broadly, MARBL-DART produces forecasts that are more accurate than those produced by MARBL alone.
- More work is needed to explain MARBL-DART's anomalous alkalinity forecasts.
- Future work: we will build on MARBL-DART to create a data assimilation system for biogeochemical parameter optimization.



- MARBL-DART provides the **novel capability** to **assimilate data into the MARBL biogeochemistry model**.
- Broadly, MARBL-DART produces forecasts that are more accurate than those produced by MARBL alone.
- More work is needed to explain MARBL-DART's anomalous alkalinity forecasts.
- **Future work**: we will build on MARBL-DART to create a data assimilation system for **biogeochemical parameter optimization**.
- This means using data assimilation to **modify the underlying model itself,** instead of just modifying the model forecasts.



- MARBL-DART provides the **novel capability** to **assimilate data into the MARBL biogeochemistry model**.
- Broadly, MARBL-DART produces forecasts that are more accurate than those produced by MARBL alone.
- More work is needed to explain MARBL-DART's anomalous alkalinity forecasts.
- Future work: we will build on MARBL-DART to create a data assimilation system for biogeochemical parameter optimization.
- This means using data assimilation to **modify the underlying model itself,** instead of just modifying the model forecasts.
- To accomplish this we will assimilate new sources of data, e.g. **satellite chlorophyll data**.



- MARBL-DART provides the **novel capability** to **assimilate data into the MARBL biogeochemistry model**.
- Broadly, MARBL-DART produces forecasts that are more accurate than those produced by MARBL alone.
- More work is needed to explain MARBL-DART's anomalous alkalinity forecasts.
- **Future work**: we will build on MARBL-DART to create a data assimilation system for **biogeochemical parameter optimization**.
- This means using data assimilation to **modify the underlying model itself,** instead of just modifying the model forecasts.
- To accomplish this we will assimilate new sources of data, e.g. **satellite chlorophyll data**.
- This will also allow us to assimilate data **more frequently** than what we are currently capable of.









Moha Gharamti





Moha Gharamti, Dan Amrhein





Moha Gharamti, Dan Amrhein, Kristen Krumhardt





Moha Gharamti, Dan Amrhein, Kristen Krumhardt, Helen Kershaw





Moha Gharamti, Dan Amrhein, Kristen Krumhardt, Helen Kershaw, and Mike Levy.





Moha Gharamti, Dan Amrhein, Kristen Krumhardt, Helen Kershaw, and Mike Levy.

Thank you to the internship organizers:





Moha Gharamti, Dan Amrhein, Kristen Krumhardt, Helen Kershaw, and Mike Levy.

Thank you to the internship organizers:

Virginia Do





Moha Gharamti, Dan Amrhein, Kristen Krumhardt, Helen Kershaw, and Mike Levy.

Thank you to the internship organizers:

Virginia Do, Jerry Cyccone





Moha Gharamti, Dan Amrhein, Kristen Krumhardt, Helen Kershaw, and Mike Levy.

Thank you to the internship organizers:

Virginia Do, Jerry Cyccone, Julius Owusu Afriyie





Moha Gharamti, Dan Amrhein, Kristen Krumhardt, Helen Kershaw, and Mike Levy.

Thank you to the internship organizers:

Virginia Do, Jerry Cyccone, Julius Owusu Afriyie, and Ben Fellman.











































REFERENCES

[1] Anderson et al, "The Data Assimilation Research Testbed: A Community Facility," *American Meteorological Society* (2009).

[2] Gharamti et al, "Ensemble Data Assimilation for Ocean Biogeochemical State and Parameter Estimation at Different Sites," *Ocean Modeling* (2017).

[3] Long et al, "Simulations With the Marine Biogeochemistry Library," *Journal of Advances in Modeling Earth Systems* (2021).

